

National Weather Service - Newport/Morehead City, NC

# Potential Tropical Cyclone Sixteen Briefing

6:30 PM

Thursday, Sep 21, 2023

What has changed:

Tropical Storm Warnings expanded westward. Storm Surge Warnings issued for portions of the area. Flood Watch now in effect for Eastern North Carolina



Potential Tropical Cyclone Sixteen



## Potential Tropical Cyclone Advisories

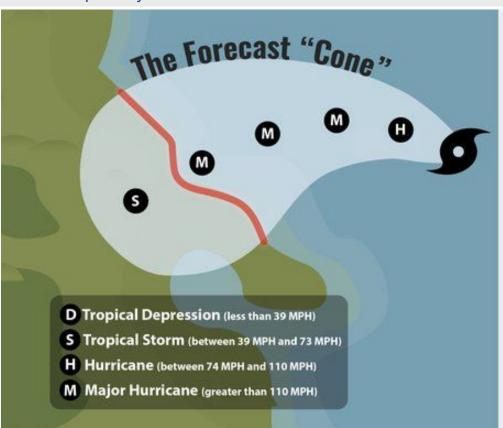
Issued **before** a tropical depression or tropical storm forms.

Provide the NWS with the ability to *issue* a watch with a full 48 hours of lead time or a warning with a full 36 hours of lead time prior to possible tropical storm, hurricane, or life-threatening storm surge conditions on land.

Contain all of the **standard NHC advisory text and graphical products** and will be issued at the standard advisory times.



Potential Tropical Cyclone Sixteen



#### What it tells you.

The probable forecast track of the center of the storm up to 5 days out from its current position.

About **two-thirds of the time**, the center of the storm will remain in the cone.

#### What it doesn't tell you.

The size of the storm.

The impacts both within the cone and outside the cone. Impacts often occur well outside of the cone.





Hazard

## **Situation Overview**

**Impacts** 

Potential Tropical Cyclone Sixteen

T I WEW I	impaoto	200411011	9
Storm Surge & Inundation	Moderate impacts: Up to 2-5 ft of inundation could result in flooding of some very low-lying roadways and properties.	All of coastal eastern NC, with greatest confidence around the lower Pamlico and Neuse Rivers.	Later Friday through Saturday night.
Wind	Moderate impacts: Tropical storm force winds could result in scattered tree damage and power outages.	All of eastern North Carolina with the strongest winds extending from the Cape Lookout area across the OBX.	Friday through Saturday.
Flooding Rain	Moderate impacts. Widespread 3-5 inches, with localized amounts around 7 inches, will could produce localized flash flooding, especially for urban and poor	Flash flooding threat extends across all of eastern NC, with greatest rainfall amounts expected along and east of US Hwy 17.	Friday through Saturday.

Last updated: 9/21/2023 6:00 PM EDT

drainage areas.

PM EDT National Weather Service - Newport/Morehead City, NC

Location

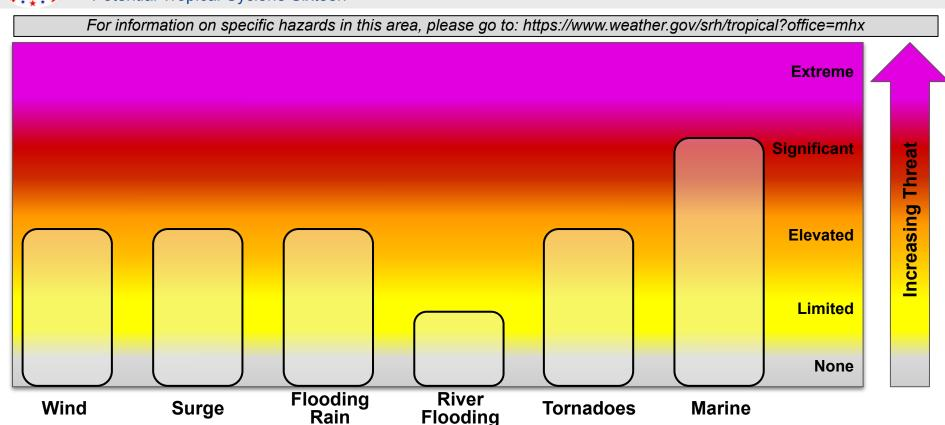
Timina



Hazard	Impacts	Location	Timing
Tornado	Moderate impacts: Several tornadoes are possible. A few places may experience tornado damage, along with power and communications disruptions.	Coastal North Carolina	Friday through Saturday.
Marine	Significant impacts: Large dangerous seas, tropical storm force winds will produce life threatening conditions to mariners.	All of NC coastal waters and sounds.	Friday morning through Saturday night.

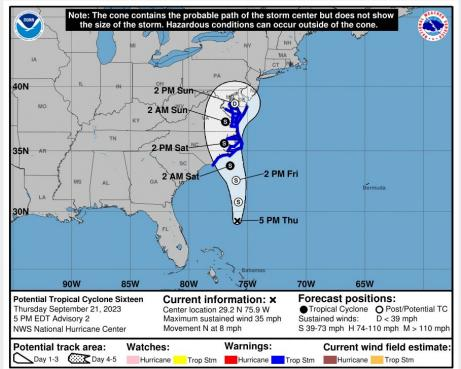


#### Threat Levels





#### Potential Tropical Cyclone Sixteen



**NOTE:** Do not focus on the exact track.

Impacts can occur well outside the area enclosed by the cone.

 Low pressure off the Southeast coast could become tropical or subtropical tonight or tomorrow.

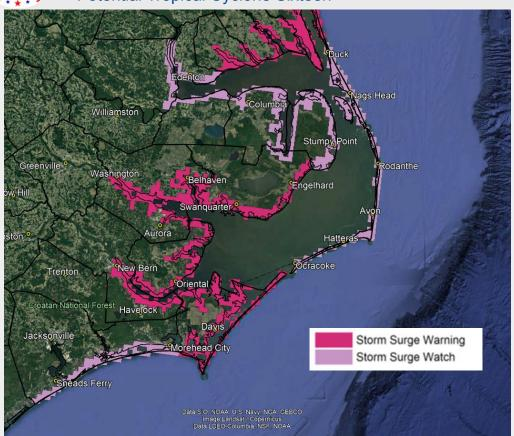
 Regardless of tropical development, the low will move toward the Carolinas, bringing impacts to eastern NC beginning Friday.

 This is a good reminder that impacts can occur well away from the center of the storm or forecast "cone".

Last updated: 9/21/2023 6:00 PM EDT National Weather Service - Newport/Morehead City, NC



# Storm Surge Watches/Warnings

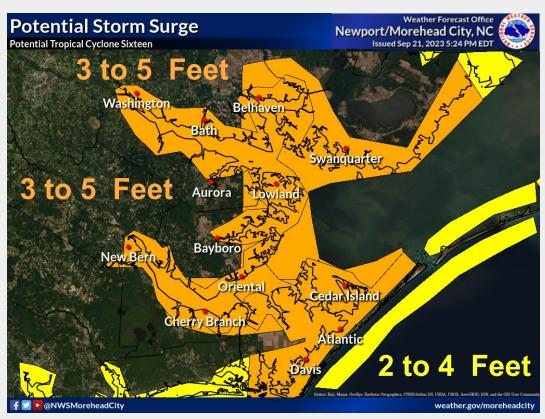


- Storm Surge Warning in effect for Red Shaded Areas
- Storm Surge Watch in effect for Purple Shaded Areas



# Potential Storm Surge Impacts

Potential Tropical Cyclone Sixteen



Moderate impact

(Orange Shaded Area):

Areas of inundation with moderate damage to marinas and docks.

Sections of near-shore escape routes and secondary routes become washed out, especially in vulnerable low spots.



## Potential Storm Surge Impacts

Potential Tropical Cyclone Sixteen



Moderate impact

(Yellow shaded areas):

Areas of inundation with moderate damage to marinas, docks.

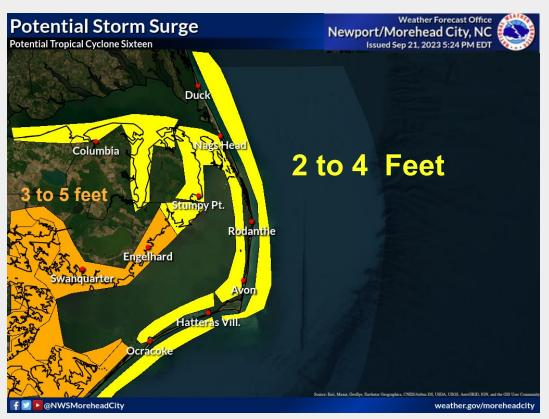
Elevated impact

(Blue Shaded Areas):

Localized inundation, mainly along immediate shorelines and in low-lying spots.



## Potential Storm Surge Impacts



- Moderate impact
  - (Yellow Shaded Areas):
- Potential for rapid water level rises (soundside) Saturday or Saturday evening.
  - Areas of inundation with storm surge flooding accentuated by waves.
  - Moderate beach erosion and localized ocean over wash.



## Wind Threat / Potential Impact

Potential Tropical Cyclone Sixteen



There is a potential for:

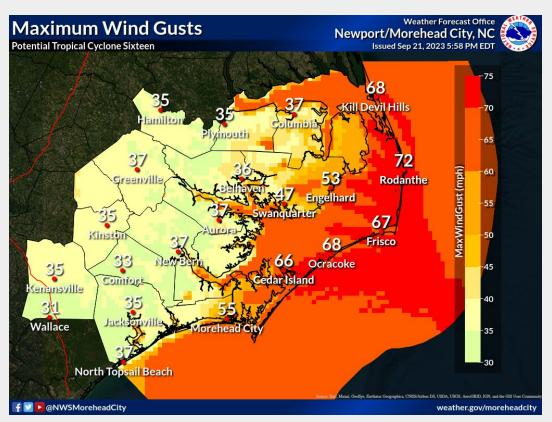
Scattered power and communication outages.

 Highest potential will be in the Orange Shaded area, closer to the coast.



#### **Maximum Wind Gusts**

Potential Tropical Cyclone Sixteen



 Highest wind speeds expected near the coast.

 Tropical storm force winds are most likely by late Friday morning.

 Strongest winds are expected Friday into Saturday.



## Inland Flooding Impacts

Potential Tropical Cyclone Sixteen



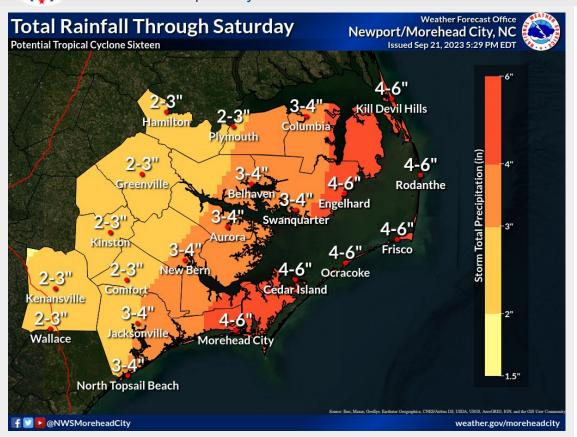
Areas outlined in Orange
have the greatest potential for
flash flooding through
Saturday.

 Localized flash flooding, especially in urban and poor drainage areas.



## **Expected Storm Total Rainfall**

Potential Tropical Cyclone Sixteen



Flood Watch now in effect.

 An average of 3" to 5" of rain is expected with isolated totals up to 7" possible.

 In the heaviest bands of rain, localized flash flooding is possible.



## Potential Tornado Impacts

Potential Tropical Cyclone Sixteen



- Highest threat in **Orange shaded areas**.
- Potential for several tornadoes in orange shaded areas.

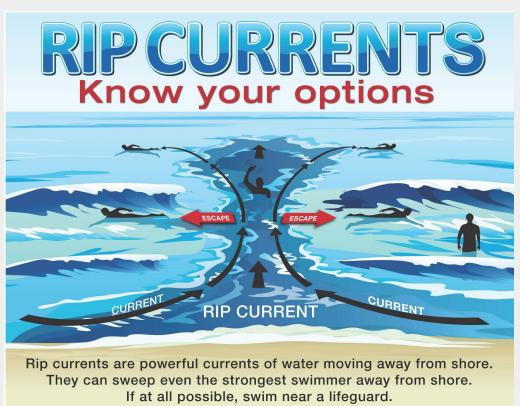
 A few places may experience tornado damage, along with power and communications disruptions.

 Nighttime tornadoes are particularly dangerous! Have multiple ways to receive warnings, and at least one that can wake you up at night!



### Rip Currents/Beach Erosion/Overwash

Potential Tropical Cyclone Sixteen



 Dangerous Rip Currents are expected through the weekend.

 Beach erosion and ocean overwash continuing through Saturday.



Confidence is **HIGH** that the event will occur Confidence is **MODERATE** regarding impacts



Storm surge inundation around 2-5 ft above ground is possible across coastal areas, with greatest confidence in impacts around the lower Pamlico and Neuse Rivers.



Tropical storm force winds possible across much of the area with scattered tree damage and power outages possible.



Flood Watch now in effect. Widespread rainfall of 3-5 inches, with locally higher amounts, could result in flash flooding issues, especially around urban and poor drainage areas.



A few tornadoes could bring locally enhanced damage, mainly across the Outer and Inner banks and Down East Carteret County.



Life-threatening surf conditions and dangerous marine conditions continue through the weekend.



Next Briefing: 900 AM Friday Method: Email

Www Web: www.weather.gov/mhx

Phone: (252) 223-5737 EXT 6

E-mail: wxobs.mhx@noaa.gov

