



۲

Strong Storm System to Bring Multiple Hazards this Week

Decision Support Briefing # 4 As of 4 PM Wed, December 21st, 2022 Briefing applies to the Morehead City/Newport, NC Area Only



What Has Changed?

- Added multiple detailed coastal flood graphics
- No big changes with this update

Weather Forecast Office Morehead City, NC



http://www.weather.gov/mhx/







Main Points				
Hazard	Impacts	Location	Timing	
Coastal Flooding	Minor to moderate impacts with water levels 2-4 ft. above ground. Flooding of low lying roadways, parking lots, and properties. Minor ocean overwash possible. Travel impacts possible along NC 12 and properties immediately adjacent to the beach.	Soundside Locations from Kitty Hawk to Hatteras Island, including Roanoke Island Minor to moderate inundation <u>Entire Coast</u> Minor ocean overwash	Friday and Saturday	
Low Water Levels	Strong west to southwest winds may cause below average water levels along the western shores of the Pamlico Sound	Neuse, Pamlico, Pungo, and Bay Rivers	Friday and Saturday	
Cold Weather	Hazardous conditions for those outdoors. Damage to pipes possible.	All of Eastern North Carolina	Friday night into Sunday morning	
Wind	Scattered power outages and tree damage.	All of eastern NC susceptible; strongest winds along the Outer Banks.	Friday	
Marine	Dangerous seas and strong, Gale force winds. Storm Force gusts possible.	Most coastal waters, sounds, and rivers.	Thursday night into Saturday morning	





Main Points				
Hazard	Impacts	Location	Timing	
Severe Weather	A few strong to marginally severe thunderstorms possible, capable of damaging winds	Greatest risk east of Highway 11	Thursday	
Heavy Rainfall	Ponding of water in low-lying and poor drainage areas. Isolated instances of flash flooding possible	Greatest risk from the Crystal Coast north through the Northern Outer Banks	Thursday	





http://www.weather.gov/mhx/

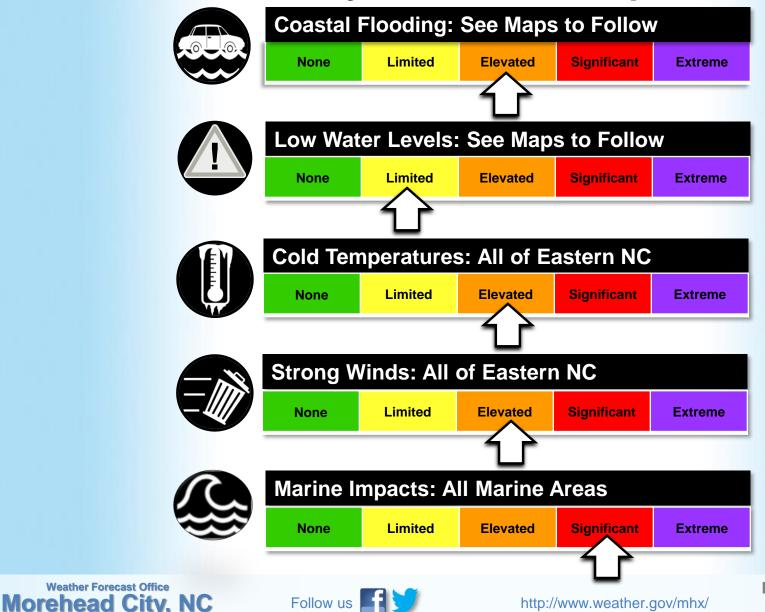
Presentation Created 12/21/2022 4:12 PM

٢





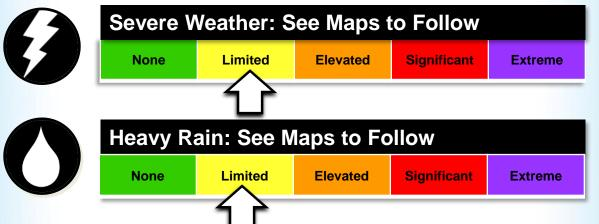
Summary of Greatest Impacts







Summary of Greatest Impacts







http://www.weather.gov/mhx/

Coastal Flooding

Minor to Moderate Coastal Flooding Possible

Moderate Flooding Possible

2 to 4 feet above ground

sound side.

Friday into Early Saturday

morning

Gum Neck

Columbia

Weather Forecast Office Newport/Morehead City, NC Issued Dec 21, 2022 3:29 PM EST



Large breaking waves, beach erosion and minor overwash Thursday into early Saturday morning

Kill Devil Hills

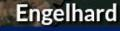
Southern Shores

Manteo

Oregor Inlet

Rodanthe

Stumpy Point



East Lake

2 @NWSMoreheadCity

Source: Esri, Maxar, GeoEye, Earthstar Geographics, CNES/Airbus DS, USDA, USOS, AeroGRID, IGN, and the GIS User Community

Coastal Flooding

Minor To Moderate Coastal Flooding Possible

Weather Forecast Office Newport/Morehead City, NC Issued Dec 21, 2022 3:30 PM EST



<u>Moderate Flooding Possible</u> 2 to 4 feet above ground sound side. Friday into Early Saturday morning

Swanquarter

Hatteras Village

Ocracoke

Cedar Island Large breaking waves, beach erosion and minor overwash Thursday into early Saturday morning

Avor

Source: Esri, Maxar, GeoEye, Earthstar Geographics, CNES/Airbus DS, USDA, USOS, AeroGRID, IGN, and the GIS User Community

💟 🔽 @NWSMoreheadCity

Coastal Flooding

Minor To Moderate Coastal Flooding Possible

Weather Forecast Office Newport/Morehead City, NC Issued Dec 21, 2022 3:30 PM EST



Minor Flooding Possible Up to I foot above ground Tonight through **Thursday Night**

LOW Water Likely Friday into early Saturday as winds shift into the west and may poise a navigation hazard

Washington Engelhard Swanquarter Aurora New Bern Havelock Davis Morehead City Large breaking waves, beach Swansborg erosion and minor

North Topsail Beach

Jacksonville

@NWSMoreheadCity

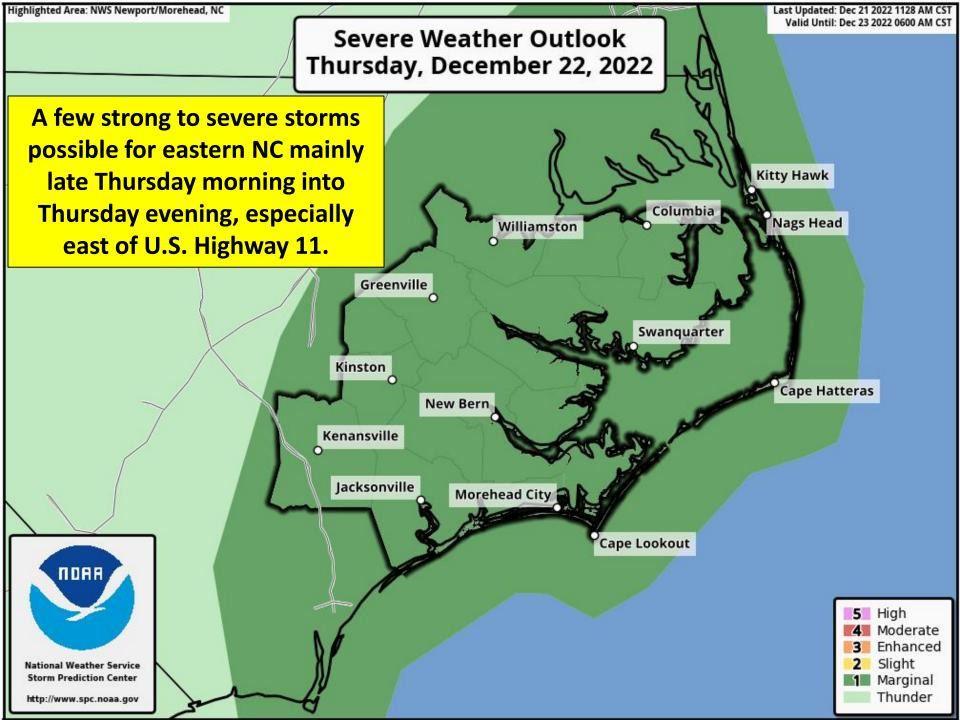
Ker

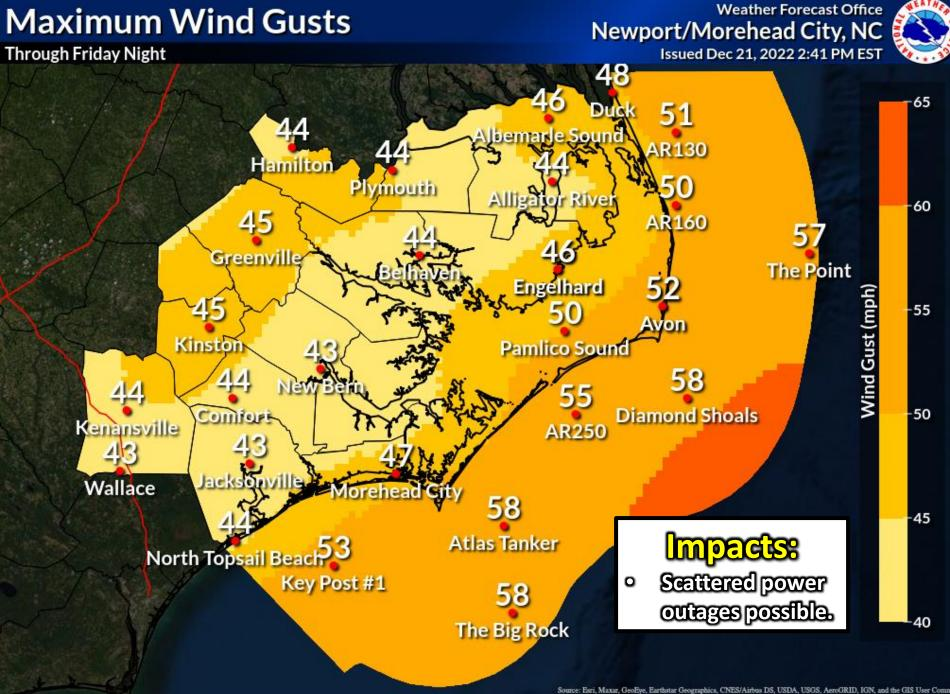
weather.gov/moreheadcity

overwash

Thursday into early Saturday

morning





💟 📘 @NWSMoreheadCity

George, Enruista Geographics, Critzovinious DS, CSDA, CSOS, AeroOktib, 1004, and the OrS Oser Commun

Total Rainfall

Through Friday Afternoon

Weather Forecast Office Newport/Morehead City, NC Issued Dec 21, 2022 2:36 PM EST

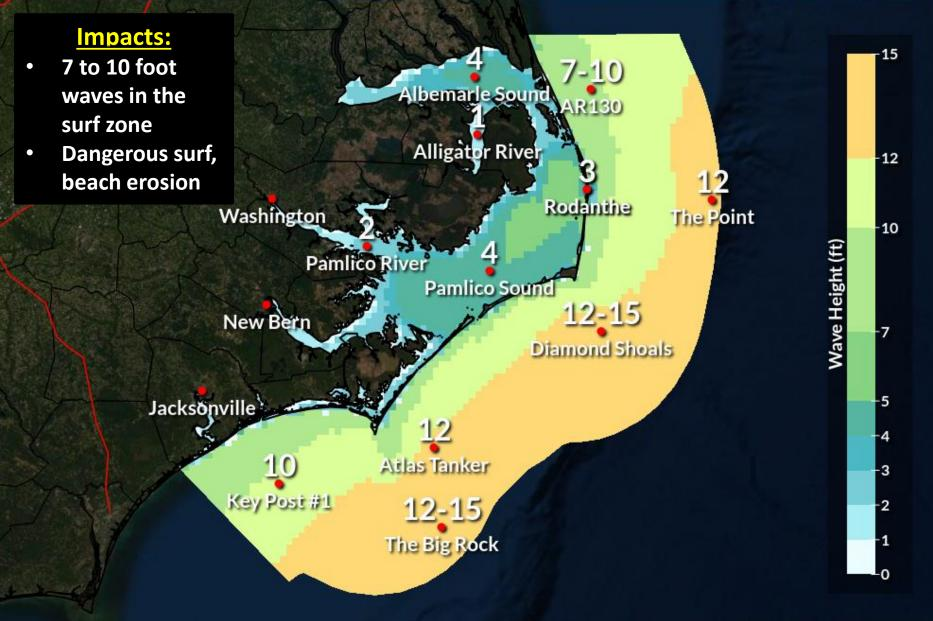


Source: Esri, Maxar, GeoEye, Earthstar Geographics, CNES/Airbus DS, USDA, USGS, AeroGRID, IGN, and the GIS User Commun

Maximum Wave Heights

Friday

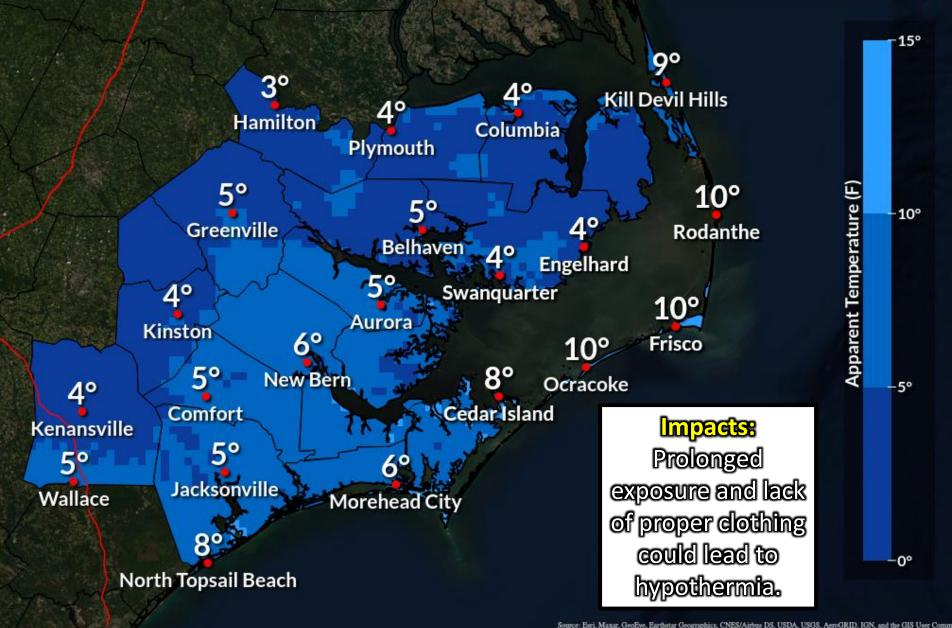
Weather Forecast Office Newport/Morehead City, NC Issued Dec 21, 2022 3:26 PM EST



Minimum Wind Chills

Friday Night into Saturday Morning

Weather Forecast Office Newport/Morehead City, NC Issued Dec 21, 2022 2:49 PM EST



🕂 💟 🔽 @NWSMoreheadCity

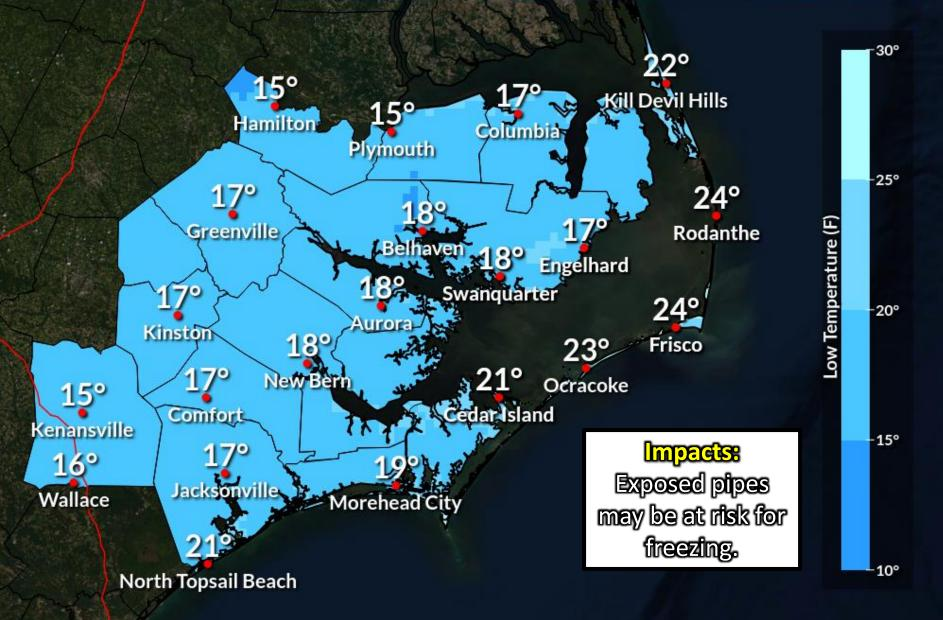
weather.gov/moreheadcity

Lows Saturday Morning

Similar Temperatures Expected Christmas Morning

Weather Forecast Office Newport/Morehead City, NC Issued Dec 21, 2022 4:04 PM EST





Source: Esri, Maxar, GeoEye, Earthstar Geographics, CNES/Airbus DS, USDA, USOS, AeroGRID, IGN, and the GIS User Commun





Event Summary

Confidence is HIGH that this event will occur, and we are expecting minor to **moderate** impacts

ONAL WEATHER SERVICE



Coastal Flooding: Minor to moderate impacts adjacent to the eastern Pamlico, Croaton and Roanoke Sounds, and Roanoke Island. Very low-lying roads and properties flooded.



Ocean Overwash: Minor overwash possible, large breaking waves, beach erosion. Portions of Hwy 12 could be impacted, especially around high tides.



Low Water Levels: Below normal water levels could impact marine traffic along the Neuse, Bay, Pamlico, and Pungo Rivers.



Cold Weather: Dangerously cold temperatures for those outdoors, and possible damage to pipes.



Strong Winds: Wind gusts to 40 to 55 mph or higher along the coast could bring scattered power outages and damage outdoor items.



Very Dangerous Marine Conditions: Seas 10-15 ft and strong Gale to Storm Force winds possible. Powerful surf and minor erosion at the beaches.



http://www.weather.gov/mhx/





Event Summary

 Confidence is HIGH that this event will occur, and we are expecting minor to moderate impacts

ONAL WEATHER SERVICE



Severe Weather: Strong damaging winds in thunderstorms could lead to downed trees and power lines. Primary threat may be around Thursday morning.



Heavy Rainfall: Rainfall totals 1-2 inches, with isolated higher amounts could bring localized flash flooding





http://www.weather.gov/mhx/





Contact and Next Briefing Information



Next Briefing can be expected by 8 AM Thursday

Briefing Webpage



٢





Weather Forecast Office Morehead City, NC



http://www.weather.gov/mhx/